Mountain Report & Webcams | Crystal Mountain Resort



WEATHER

STATUS

CAMS

SUMMIT 6- 21°^F ❤

À-

-0

Good Morning and Happy New Year! Our grooming crews have been working hard all night laying corduroy on some of your favorite runs, and there is still plenty of powder to be found around the mountain. Come on up for another beautiful day of skiing and riding at Crystal! Please do your part to stay safe and keep us open by wearing proper masks indoors. Uphill travel is allowed only thru the Meadow and Quicksilver. Check online (listed below) for current uphill travel status.

Night skiing is canceled Dec 30 through Jan 2 due to extremely cold temps and unsafe driving conditions. Night skiing on weekends will resume January 7. Please read the details HERE. Remember to sign up for a FREE seat on the Crystal Mountain Express Bus now running daily through January 2. Paid parking is now in effect daily through January 2nd and Friday through Sunday all season. Learn more about the new Parking & Transportation Options before heading up. As a reminder all 21/22 season's pass holders must register their license plate online or will be subject to parking violations this season.

Mountain Forecast 12/31/2021 3:00 PM

New Year's Day delivers another dose of brass monkey weather with broken skies and variable winds at ridgetops. Freezing levels will begin to rise Saturday afternoon ever so slightly along with increasing ridgetop winds. Weather in the PNW begins to take a turn as we brace ourselves for stormy encounters.

Friday Night: Partly Cloudy. Freezing level Oft. Light WNW winds at ridgetops.

Saturday: Partly Sunny. Freezing increasing to 1000ft. Light to moderate SW winds at ridgetops.

Saturday Night: Overcast. Freezing level 500ft. Moderate increasing to strong S winds at ridgetops.

Weather Outlook: Just South of Valdez, a swollen low-pressure system is poised to pitch into the PNW. Expect cranky winds early morning Sunday with increasing strong to very strong South winds whipping our ridgelines before subsiding Monday. Post frontal snow showers should be quite generous with continued cooling through the extended.

Forecaster: Mike Haft

OTHER IMPORTANT UPDATES

Summit House is closed today due to staffing shortage. We apologize for the inconvenience. Stop by Tower 16 for grab-and-go food at the summit; Campbell Basin Lodge for mid-mountain lunch; Rafters, Fireside Cantina and Cascade for all-day food at the base.

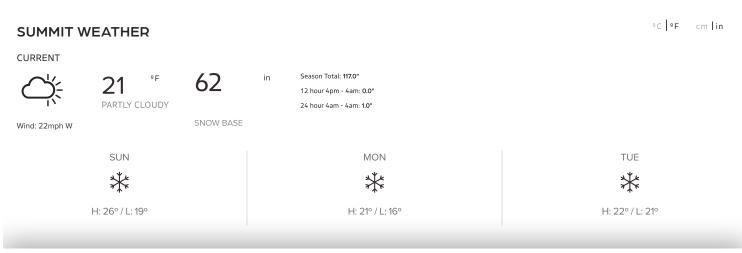
Masks are required indoors at all times unless actively eating or drinking, we appreciate your cooperation. All current Covid-19 protocols can be found HERE.

Reminder when dining in any of our indoor venues please respect that outside food and beverages are not allowed in our licensed establishments per Washington State law. Outside food is only permitted at outdoor picnic tables or back at your vehicles.

What's new this season? Check out all our fresh additions HERE.

UPHILL TRAVEL ADVISORY

Uphill travel is currently subject to regular winter operating season restrictions. Watch out for heavy equipment, snow making, and other maintenance work. If you are planning to travel uphill please make sure you read and understand our **polices** and look for approved routes before heading out.





BASE WEATHER





STATUS 11/11 Lifts 2600/2600

Acres

CAMS



CHAIR 6 (7,002 FT.)

85/85 Trails MENU



SUMMIT ゐ॔:- 21°^F ❤ 0

Download/Print Report



TRAILS ~

All Lower Mountain Frontside High Campbell North South

Closed Trails On

LOWER MOUNTAIN	20 /20 OPEN
After Burn Open	飍
Boondoggle Open	
Broadway Open	飍
Discover Meadow Open	a
Downhill Open	₽
Gold Hills Open	飍
Little Magoo Open	a
Lower Arwine's Open	a
Lower Chappelle's Open	飍

MENU

MENU	SUMMIT 2 Č. 21'F ✓	
Mr. Magoo Open		
Queens Open		飍
Quicksilver Open		畾
Rolling Knolls Open		畾
Sideburn Open		飍
Snow Garden Open		
Stump Farm Open		
Tinkerbell Open		
Upper Chappelle's Open		飍
Wally's Way		飍

FRONTSIDE	37 /37 OPEN

Berry Patch Open	
Sill's Face Open	
Blazing Elk Open	
Buck Open	
Bull Run Open	
Deer Fly Open	₽
	apen Sill's Face Jopen Slazing Elk Jopen Bull Run Open

Exterminator Open

Open



MENU		SUMMIT ☆- 21 ^{-F} ✓	
Green ' Open	Valley		畾
Grubst a Open	ake		飍
Howeir Open	ds		飍
Huckle Open	berry		₽
Kelly's Open	Gap Road		≞
Left A Open	ngle Trees		
Little P Open	ortillo		
Little S Open	hot		畾
Lower Open	Ferk's		
Lucky S Open	Shot		畾
Melby's Open	5		
Mel's L Open	eft		飍
Mel's R Open	ight		<u>الله الم</u>
Memor Open	ial Forest		
Middle Open	Ferk's		飍
Pro Co Open	urse		

Right Angle Open

1/1/22, 5:36 PM



5:36 PM	Mountain Report & Webcams Crystal Mountain Resort			
MENU		SUMMIT Č ⁽ - 21' ^F ❤	2	F
Sheppard Open				
Sled Face Open				
Sluiceway Open				
Snorting Elk Open				
Snorting Elk Bowl Open				
Sunnyside Open				
The Doors Open				
Upper Arwine's Open				飍
Upper Ferk's Open				飍
West Face Open				
Willie's Run Open				
GH CAMPBELL				4 /4 OPE
Bear Pits Open				
Campbell Basin Open				

Powder Bowl Open

The Throne Open

NORTH

Brand X Open

21/21 OPEN

SUMMIT

à:

21°F 🗸

MENU

Employee Housing

Open

Glory Days

Open

I-5

Open

Lower Brand-X Cliff Open

Lower Otto Bahn

Open

Morning Glory Bowl

Open

Niagaras

Open

Northway

Open

O-Meadows

Open

Paradise

Open

Paradise Bowl

Open

Paradise Trees

Open

Penny Dawg's

Open

Pucker's Gulch

Open

Spook Hill

Open

The Nose Open

Upper Northway Open



SUMMIT

À-

21°F 🗸

MENU

Open

SOUTH

A-Basin Open

Silver Basin Open

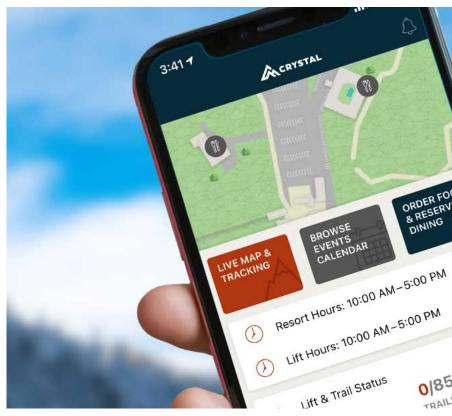
Silver King Open

Three Way Peak Open

CRYSTAL **MOBILE APP**

Stay up to date with the latest information from around the resort. Get push notifications with news and events information. Plus track your activity on the mountain with the Crystal Mountain Resort App.

GET THE CRYSTAL MOBILE APP >



STAY CONNECTED WITH EMAIL AND TEXT ALERTS

SIGN UP

ABOUT

Hours

EMPLOYMENT Careers & Seasonal Jobs

MEDIA

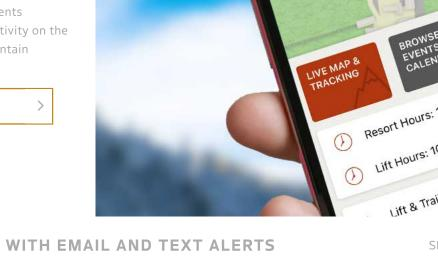
Announcements Environment

MORE INFO Mountain Stats Mountain Safety

CONNECT

Donations Stay Connected

Contact Us Partners







Mountain Report & Webcams | Crystal Mountain Resort



0

©2022 Cr



33914 Crystal Mountain Blvd.

Privacy Policy

Terms of Service

Photo Upload Terms of Use

Accessibility Cookie Settings

Alterra Mountain Company

MENU

Enumclaw, WA 98022

https://www.crystalmountainresort.com/the-mountain/mountain-report-and-webcams#/